ISSN: 2301-6590





## Proceedings ICETD 2012

The First International Conference in Engineering and Technology Development









Universitas Bandar Lampung 20 - 21, June 2012 Lampung, Indonesia

#### PREFACE

The activities of the International Conference is in line and very appropriate with the vision and mission of the UBL to promote training and education as well as research in these areas.

On behave of the First International Conference of Engineering and Technology Development (ICETD 2012) organizing committee; we are very pleased with the very good responses especially from the keynote speakers and from the participants. It is noteworthy to point out that about 45 technical papers were received for this conference

The participants of conference come from many well known universities, among others: Universitas Bandar Lampung, International Islamic University Malaysia, University Malaysia Trengganu, Nanyang Technological University, Curtin University of Technology Australia, University Putra Malaysia, Jamal Mohamed College India, ITB, Mercu Buana University, National University Malaysia, Surya Institute Jakarta, Diponogoro University, Unila, Universitas Malahayati, University Pelita Harapan, STIMIK Kristen Newmann, BPPT Lampung, Nurtanio University Bandung, STIMIK Tarakanita, University Sultan Ageng Tirtayasa, and Pelita Bangsa.

I would like to express my deepest gratitude to the International Advisory Board members, sponsors and also welcome to all keynote speakers and all participants. I am also grateful to all organizing committee and all of the reviewers which contribute to the high standard of the conference. Also I would like to express my deepest gratitude to the Rector which give us endless support to these activities, such that the conference can be administrated on time.

Bandar Lampung, 20 Juni 2012

Mustofa Usman, Ph.D ICETD Chairman

## **PROCEEDINGS**

The First International Conference in Engineering and Technology Development (ICETD 2012)

> UNIVERSITAS BANDAR LAMPUNG Bandar Lampung, Indonesia June, 20-21 2012

> > Sterring Commite Chairman Mustofa Usman

> > > Co-Chairman Marzuki

Ahmad Cucus
Agus Sukoco
Dina Ika Wahyuningsih

Treasure Maria Shusanti Febrianti

Committee Member
Indyah Kumoro
Fritz Akhmad Nuzir
Baginda Simaimban
Berry Salatar
Harpain
Yuthsi Aprilinda
Usman Rizal
Andala Rama P.Barusman
Yanuar Dwi Prasetyo

## International Advisory Board

Ahmad F. Ismail, Malaysia Hon Wei Leong, Singapore Mustofa Usman, Indonesia Imad Khamis, USA Moses L. Singih, Indonesia Y. M.Barusman, Indonesia Andreas Dress, Germany Rozlan Alias, Malaysia Faiz A.M.Elfaki, Malaysia Rudi Irawan, Indonesia Warsono, Indonesia Gusri Ibrahim, Indonesia Raihan Othman, Malaysia Jamal I Daoud, Malaysia Zeng Bing Zen, China Riza Muhida, Indonesia

Tjin Swee Chuan, Singapor Heri Riyanto, Indonesia Khomsahrial R, Indonesia Agus Wahyudi, Indonesia Rony Purba, Indonesia Lilies Widojoko, Indonesia Alex Tribuana S, Indonesia

### **Organizing Committee**

Chair Person Prof. DR. Khomsahrial Romli, M.Si

> Vice Chair Person Drs. Harpain, M.A.T., M.M

Secretary Fritz Akhmad Nuzir, S.T., M.A Ahmad Cucus, S.Kom., M.Kom

> Treasure Dian Agustina, S.E.

Special Events

DR. Zulfi Diane Zaini, SH., MH

DR. Baginda Simaibang, M.Ed

Zainab Ompu Jainah, SH., MH

DR. Alex Tribuana S., ST., MM

Erlangga, S.Kom

Recepcionist
Berry Salatar, A.Md
Yanuar Dwi Prasetyo, S.Pd.I., M.A
Siti Rahma Wati, S.E
Ardiansyah, ST., MT
Sofie Islamia Ishar, S.T., M.T
Taqwan Thamrin, S.T., M.Sc

Transportation and Acomodation
Irawati, SE
Usman Rizal, S.T., MMSi
Hendri Dunan, S.E., M.M
Rifandi Ritonga, S.H
Desi Puspita Sari, S.E
Roby Yuli Endra, S.Kom
Tanto Lailam, S.H
Ilyas Sadad, S.T., M.T

Publication and Documentation
Ir. Indriati Agustina Gultom, M.M
Monica Mutiara Tinambunan, S.I.Kom., M.I.Kom
Noning Verawati, S.Sos
Hesti, S.H
Rifandi Ritonga, SH

Olivia Tjioener, S.E., M.M Violita, S.I.Kom

Cosumption
Dra. Yulfriwini, M.T
Dra. Agustuti Handayani, M.M
Susilowati, ST., MT
Wiwin Susanty, S.Kom
Reni Nursyanti, S.Kom

DR.Dra. Ida Farida, M.Si

Facility and Decoration
Zainal Abidin, SE
Ahyar Saleh, SE
Eko Suhardiyanto
Dina Ika Wahyuningsih, A.Md
Wagino
Sugimin

## **Table Of Content**

_	zing Committee	
Karma	te Speaker	
1.	Zinc-Air Battery – Powering Electric Vehicles to Smart Active Labels  Dr. Raihan Othman	1
2.	Enhancing Heat Transper Using Nanofluids(abstract)  Prof. Ahmad Faris Ismail	6
3.	Rapid Prototyping and Evaluation for Green Manufacturing RizaMuhida, Ph.D	7
4.	Indonesia's Challenge to Combat Climate Change Using Clean Energy Rudi Irawan, Ph.D	12
5.	Paraboloid-Ellipsoid Programming Problem Prof.Dr. Ismail Bin Mohd	15
6.	Model Development of Children Under Mortality Rate With Group Method of Data Handling  Dr. IingLukman	27
7.	The Modified CW1 Algorithm For The Degree Restricted Minimum Spanning Tree Problem  Wamiliana, Ph.D.	36
8.	The Fibre Optic Sensor in Biomedical Engineering and Biophotonics  Prof. TjinSweeChuan	
Speake		
1.	Web-Based Service Optimization with JSON-RPC Platform in Java and PHP  WachyuHari Haji	1
2.	Trouble Ticketing System Based Standard ISO10002: 2004 To Improve Handling of Complaints Responsibility  Ahmad Cucus, Marzuki, AgusSukoco, Maria ShusantiFebrianti, Huda Budi Pamungkas	6
3.	Design of Warehouse Management Application Tool for Controlling The Supply Chain Anita Ratnasari, Edi Kartawijaya	10
4.	Development Of Decision Related Engine Using Integration Of Genetic Algorithm And Text Mining  EvianaTjaturPutri, Mardalena, Asmah	15
5.	Implementing CBR on The College Rankings Based on Webometrics with EPSBED's Data and Webometrics Knowledge	

Universitas Bandar Lampung Faculty od Engineering and Faculty of Computer Science

	Marzuki , Maria Shusanti F, Ahmad Cucus , AgusSukoco	19
6.	Paypal Analysis as e-Payment in The e-Business Development  Nomi Br Sinulingga	24
7.	Decision Support System for Determination of Employees Using Fuzzy Decision Tree Sinawaty#1, YusniAmaliah	28
8.	Analysis of Factors Influencing Consumer Behavior Bring Their Own Shopping Bag (Case Study KecamatanTembalang)  Aries Susanty, DyahIkaRinawati, FairuzZakiah	33
9.	The Use of Edge Coloring Concept for Solving The Time Schedule Problem at Senior High School (Case Study at SMAN 9 Bandarlampung)  RahmanIndraKesuma, Wamiliana, MachudorYusman	41
10.	Analysis Of Web-Education Based on ISO / IEC 9126-4 For The Measurement Of Quality Of Use  Margariti Agreefylices Abroad Cross Mario Shuganti Education Lies Deville	16
	Marzuki, AgusSukoco, Ahmad Cucus, Maria ShusantiFebrianti, Lisa Devilia	40
11.	The Used of Video Tracking for Developing a Simple Virtual Boxing  David HabsaraHareva, Martin	55
12.	M-Government as Solutions for E-Government problems in Indonesia Ahmad Cucus, Marzuki, AgusSukoco, Maria ShusantiFebrianti	60
13.	Open Source ERP for SME  Tristiyanto	65
14.	Improvement in Performance of WLAN 802.11e Using Genetic Fuzzy Admission Control SetiyoBudiyanto	70
15.	Cloud Computing: Current and Future  TaqwanThamrin, Marzuki, Reni Nursyanti, Andala Rama Putra	75
16.	Implementing Information Technology, Information System And Its Application In Making The Blue Print for The One Stop Permission Services  Sri AgustinaRumapea, HumuntalRumapea	80
17.	Integration System Of Web Based And SMS Gateway For Information System Of Tracer Study  EndykNoviyantono, Aidil	86
18.	Fuzzy Logic Applied To Intelligent Traffic Light  EndykNoviyantono, Muhammad	93
19.	Solving and Modeling Ken-ken Puzzleby Using Hybrid Genetics Algorithm  Olivia Johanna, Samuel Lukas, Kie Van IvankySaputra	98
20.	GIS Habitat Based Models Spatial Analysis to Determine The Suitability Of Habitat For Elephants  AgusSukoco	103
	118400411000	103

			Computer	

21.	The Course Management System Workflow-Oriented to Control Admission and Academic Process  Usman Rizal, YuthsiAprilinda	108
22.	Fuzzy Graphs With Equal Fuzzy Domination And Independent Domination Numbers  A.Nagoorgani, P. Vijayalakshmi	115
23.	Solving Pixel Puzzle Using Rule-Based Techniques and Best First Search  Dina Stefani, Arnold Aribowo, Kie Van IvankySaputra, Samuel Lukas	118
24.	Capacity Needs for Public Safety Communication Use 700 MHz as Common Frequencyin Greater Jakarta Area SetiyoBudiyanto	125
25.	Impact of Implementation Information Technology on Accounting Sarjito Surya	132
26.	Document Management System Based on Paperless WiwinSusanty, TaqwanThamrin, Erlangga, Ahmad Cucus	135
27.	Traceability Part For Meter A14C5 In PT Mecoindo Of The Measurement Of Quality Of Use  Suratman, WahyuHadiKristanto, AsepSuprianto, MuhamadFatchan, DendyPramudito	139
28.	Designing and Planning Tourism Park with Environment and Quality Vision and Information Technology-Based(Case Study: Natural Tourism Park Raman Dam)  Fritz A. Nuzir, AgusSukoco, Alex T	149
29.	Smart House Development Based On Microcontroller AVR-ATMEGA328  Haryansyah, Fitriansyah Ahmad, Hadriansa	157
30.	Analyze The Characteristic of Rainfall and Intensity Duration Frequency (IDF) Curve at Lampung Province Susilowati	161
31.	The Research of Four Sugarcane Variety (Saccharum officinarum ) as The Raw Materials of Bioethanol Production in Negara Bumi Ilir Lampung  M.C.Tri Atmodjo, Agus Eko T, Sigit Setiadi, Nurul Rusdi, Ngatinem JP, Rina, Melina, Agus	
32.	Design an Inverter for Residential Wind Generator Riza Muhida, Afzeri Tamsir, Rudi Irawan, Ahmad Firdaus A. Zaidi	
33.	The Research of Two Sugarcane Variety ( <i>Saccharum officinarum</i> ) as The Raw Materials of Bioethanol Production in Negara Bumi Ilir - Lampung M.C. Tri Atmodjo, Agus Eko T., Sigit Setiadi, Nurul Rusdi, Ngatinem JP, Rina, Melina, Agus H.	100
34.	Design of Plate Cutting Machine For Cane Cutter (Saccharum Oficinarum) Use Asetilin Gas  M,C, Tri Atmodjo, Tumpal O.R, Sigit D.Puspito	

1 <sup>st</sup> International	Conference on	Engineering	and Technology	Development
(ICETD 2012)				

ISSN 2301-6590

Universitas Bandar Lampung Faculty od Engineering and Faculty of Computer Science

35.	Behaviour of Sandwiched Concrete Beam under Flexural Loading  Firdaus, Rosidawani	191
36.	Diesel Particulate Matter Distribution of DI Diesel Engine Using Tire Disposal Fuel  Agung Sudrajad	196
37.	Microstructure Alterations of Ti-6Al-4V ELI during Turning by Using Tungsten Carbide Inserts under Dry Cutting Condition Ibrahim, G.A. Arinal, H, Zulhanif, Haron, C.H.C	200
38.	Validation Study of Simplified Soil Mechanics Method Design with Kentledge Pile Loading Test of Bored Pile Lilies Widojoko	204
39.	Performance Assessment Tool for Transportation Infrastructure and Urban Development for Tourism Diana Lisa	211
40.	Earthquake Resistant House Building Structure Ardiansyah	221

Faculty od Engineering and Faculty of Computer Science

# Designing and Planning Tourism Park with Environment and Quality Vision and Information Technology-Based

(Case Study: Natural Tourism Park Raman Dam)

Fritz A. Nuzir #1, AgusSukoco #2, Alex T #3

#Informatics Engineering Program, University of Bandar Lampung

Jl. Z.A. Pagar Alam no. 26 Bandar Lampung

aqus.sukoco@ubl.ac.id

Abstract—At present, the role of tourism ranked as the largest industryinIndonesiaeven in the worldand is aneconomicsectorthat has avery rapid growthand potentialjobsprovider. One ofa growingtourismsectorinIndonesiais anatural tourist attractions, Raman Damas one of thenatural tourism potential of its existencecannotbe developedandmanaged properly. Tourism Park Raman **Damsite** planning pays attention severalaspects:Environmental Issues. The Past Metroandalignmentsofsurrounding communities.

TW RamanDamconstruction, is expected tohave a visionto improvepeople's livesaround it. Apartfrom the economic, educationand participationconcerningtourismare expected to formeither to the surrounding community.

InternationalStandardISO9001:2008whichspecifies forquality managementsystemsforRamanDamParkthat need to becontinuallydemonstrated its abilityto producegood servicetovisitorsand stakeholders, as asenvironmentalmanagementsystems(EMS) ieISO14001:2004 standardisasofthe overall management systemwhich includesorganizationalstructure, planningactivities, responsibilities, procedures,in implementation ofthetourisminformationsystem, supported by e-tourism inasimple understandingcan be definedasacomputer-based providesinformationforseveral users with similar needs.

#### Keyword-Quality Management System, Environment, e-tourism

#### I. INTRODUCTION

#### 1.1. Background

Tourismsectoris ofIndonesialeading sectorsthat one andbenefitto havesignificantvalue the advancement oflocalandglobaleconomy, the tourismsectorsinceitwas listedasthelargestindustryinIndonesiaeven in the worldand is aneconomicsectorthat has avery rapid growthand ofemploymentproviders. One ofa growingtourismsectorinIndonesiaisthe natural attraction, it can attract the attention of many tourists for its natural beauty.

Judgingfromthe structure ofMetroCity's economy, tourismsectorhas not contributed to the PDRB of MetroCity. This is becausethe Metro CityArea included as area that has lack of tourist attraction, besides it is also alack ofdevelopment of the existing tourism and tourism potential that can be used as the object of tourist destinations. And if the tourisms ector can be well, developedandmanaged itis really expected toincreasetourist attractionas well asincreasing the revenue (PAD) and the economic growth of the tourism sector and per capita income of the community.

RamanDamas one of thenaturaltourism potential ofits existencecannotbe developedandmanaged properly. Natural tourist located the Village Purwoasri, sitesare in NorthMetroDistrictisdirectly adjacent to the Regencyof CentralandEastLampung. RamanDamareahas atotal areaof26hectaresconsistingof24hectaresof landEx. Bengkokand2ha of forestsengon trees, entranceto the location oftheRamanDamPark is Komodo Street.RamanDamareahasthe potential to beused as a potential tourist attraction. Nature of the potentialat the locationof thisRamanDam Parkisadam which is quitelarge witha fairlydensetreesandlushandagricultural potentialthat canbe tourismandagriculturaltourism(Agro-Tourism).

#### 1.2. Vision, Mission, Goals and Objectives

Raman Dam Park Visionisto bethe largestparkinLampungprovince which has environmental vision, uniqueness oftheColonization theme(the history of MetroCity), is educative,community based, andable toreach out tovarious levelsof society. Time periodforachievingthe vision ofRamanDam Parkis10 years.

While TheRaman Dam Park Missions are:

## 1<sup>st</sup> International Conference on Engineering and Technology Development (ICETD 2012)

Universitas Bandar Lampung

Faculty od Engineering and Faculty of Computer Science

- 1. Having a variety of unique attractions and with the highest number in the province of Lampung.
- 2. Establishing and maintainingenvironmental conservationinRamanDamPark.
- 3. Buildingandpreserving knowledgeabouthistorical and cultural City of Metrothroughvarious tourism objects.
- 4. Building acommunity-basedtourism.
- 5. Providing a variety of tourism objects that are able to reachall levels of society in accordance with the character of the target market.

4.

#### 1.3. Objectives and Targets

Objectives and Targets of Raman Dam Park are as follows:

- 1. Building the appropriate vehicle for tourism to the area of Raman Dam.
  - a. Building agro-themed tourisms objects.
  - b. Building tourism objects that utilize condition of the river around the dam of Raman.
- 2. Building 10 kinds of tourism object vehicles.
  - a. Building agro parks, playgrounds, botanical garden, recreation area, camping, outbound area, dining area, an area of water attractions, area lodging, and tourist villages.
  - b. Building a vehicle museum, waterboom, amphitheater, tourist cabin, jogging area, area cycling, ATV area, canoe area, area gig, shuttle bus, and gift shop.
  - c. Building the night market on a regular basis.
- 3. Integrating tourism object modes with a natural sense.
  - a. Designing a variety of modes and objects in the Raman Dam Nature Trail with a natural sense.
  - b. Designing a natural atmosphere of Raman Dam Park as a tourist attraction modes.
- 4. Building modes and all components of the Raman Dam Park with the theme of colonization.
  - a. Designing a variety of rides and objects in the Raman Dam Park with the feel of colonization.
  - b. Designing HR Raman Dam Park for the style of colonization.
- 5. Integrating the story with the history of Metro city with the modes of Raman Dam Park.
  - a. Displaying a "living museum" that the city's history themed modes and Metro on each component of the Raman Dam Park. The purpose of the "living museum" here is the human resources and manpower to themed lifestyle colonization.
  - b. Designing stories in the history of Metro City "inanimate objects" on each mode and component Raman Dam Park.
     The purpose of the "inanimate objects" here are paintings, photographs, building form, and writings.
- 6. Integrating cultural city with rides Metro Raman Dam Park.
  - a. Arranging the layout of the modes and component of Raman Dam Park in accordance with the layout of the city of Metro.

- Involving the city's cultural arts or arts and culture of Metro Lampung into any mode and component of Raman Dam Park.
- 7. Utilizing human resources from communities around the Raman Dam Park.
- 8. Building modes of tourism objects, tourist elements and attraction according to the character of the target market.

#### II. METHOD

#### 2.1.2 Materials and Devices

Materials used in this study include: 1) Map RBI scale of 1: 50,000, 2) map area, and 3) questionnaire (visitors and the community). While the tools used in this study include:

- 1) GPS Garmin 12 CX, 2) pocket camera, 3) camera telezoom,
- 4) binocular, 5) handycam, 6) tape recorder, 7) computers, 8) theodolites horizontal, and 9) stationery

#### 2.1.3. Activities Survey

In the field survey, conducted stages, namely: the orientation of the field, the identification and inventory of tourism resources and its components as well as observing the condition of the demographic community and visitors.

#### 2.1.4. Data Analysis

Analysis of Tourism Development in Raman Dam viewed from the side of the preparations (Supply) and Interest Level (Demand), designed to cover all the potential of tourism resources (supply) and the characteristics of the market / consumer (demand). The main focus of this research is the study of:

1) The tourist objects and attractions, 2) the characteristics of the surrounding community, 3) supporting resources (facilities and infrastructure, and institutional management, accessibility and accommodation, tourism andhuman resources), 4) good tourism policy center (in tourism and forestry) and local policy (the City), 5) visitor perceptions and motivation, and 6) the potential and problems of the region.

#### 2.1.5 Types and Sources of data

Preparation of tourism development plan will be made after all the data obtained are analyzed. From these data will be obtained a comprehensive tourism development plan.Raman Dam with a foundation of concepts and a clear strategy.

The type of data used consists of primary data and secondary data. Primary data is data obtained from the field, while the secondary data is contained in the data base in Raman Dam and some lieteratures.

The primary data required in this activity are:

1. Tourism resource and its components (vegetation, wildlife, water resources, scenery, artificial, cultural sites and communities, where a distinctive and unique) as well as tourist attractions that have a selling value (selling value);

## 1<sup>st</sup> International Conference on Engineering and Technology Development (ICETD 2012)

Universitas Bandar Lampung

Faculty od Engineering and Faculty of Computer Science

- 2. Perceptions, and motivations of visitors to see the demand coming from the tourist objecta and attractions of actual and potential characteristics of tourists, tourist activities and attractions that appeal to tourists; Secondary data are taken in the form:
  - 1. General state Raman Dam that have relevance to tourism development (location, size, status, climate, topography and soils, hydrology, etc.);
  - 2. Policies governing the activities of tourism in the Raman Dam:
  - 3. Other data as supporting data related to this activity.

#### a. Data CollectionMethod

Data collection methods mentioned above will be done gradually, by way of book study, field observation and direct observation in the field.

#### b. Library Studies

Literature is the initial activity of a research activity that is the success of primary data collection. The data will be collected through various information media, such as textbooks, brochures, documents, which support research and policy and legislation governing.

#### c. Field observations

Field observations made directly in the Raman Dam area. This activity aims to look at the general condition of the region related to the purpose of research, where the activities will be conducted by way of interviews with stakeholders and observations of the field quickly. Field data collection will be done in two activities, namely: orientation and interviews.

#### 2.1.6 Data Analysis Techniques

#### a. Descriptive Analysis

Descriptive analysis is used to describe the overall descriptive of the objects and attractions owned by the park, facilities and infrastructure conditions, policies and forms of management development areas.

#### III. ANALYSIS OF CIRCULATION AND ACTIVITIES

#### 3.2.1. Circulation analysis of Raman Dam Nature

TrailCirculation network intended to connect the space, objects and attractions to one another in a travel path for a certain period of time effectively and efficiently. Plan of the circulation path of lane loop model with a path in and out of tread on the same track. Circulation path is divided into three types of circulation path, which is the primary line, secondary line and tertiary line. The division into three types of pathways is intended to create order, to safeguard the interests and functions of each room as well as to create convenience for travelers when visiting.



Figure 1. CirculationpatternsExecutiveandManagement

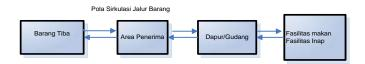


Figure 2. Circulationpatterns of Line Items

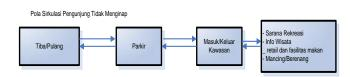


Figure 3. Circulation PatternsThat Visitors Do NotStay

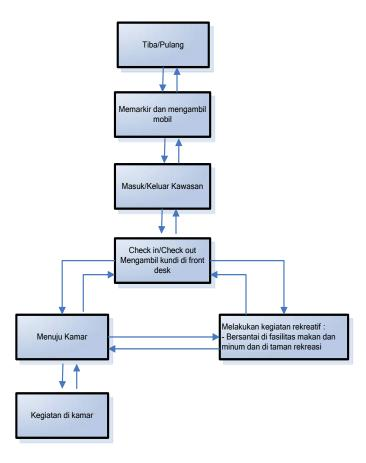


Figure 4. Circulationpatterns of visitorstay

Faculty od Engineering and Faculty of Computer Science

#### I. ActivityAnalysisof TW DAM Raman

TABLE1. NEEDSANALYSIS OFTHETW DAM RAMAN

No.	Persons	Activities	Facilities/Needed Rooms		
1.	Tourists are not staying	_	recreation facilities on land, restaurants, snacks centers,		
2.	Tourists are staying	Sitting, water and land recreation, dining, visiting the tourism center, shop, stay, watch the show at night, watch the sun rise, etc.	recreational facilities on land, stay facilities, hotel reception area, bar, restaurant, cheap snacks centers, souvenit stells tourist information		
3	Trader	Come in, drop out of goods, bringing goods into the stalls, and go home and rest	Stalls, warehouses, public facilities, loading dock area.		
3.	Tourism Area Management	,	Employees' Parking area, working room, lockers, dinning room, tower view, controlling areas.		
4.	Stay Facility Manager		Employees' Parking area, working room, lockers, dinning room, service division.		

#### 1.1. Object and Tourist Attractions

Attraction or a tourist attraction at the heart of the tourism industry which is unique, characterized, and the attraction for visitors is a tourist area. Optimization attractions is one way of preserving the natural, cultural and man-made artifacts. Mainstay attractions in TW Dam Raman can be categorized into the following themes:

#### 1.1.1. Entertainment and Recreation

Themes embodied in the entertainment and recreational attractions are planning good potential to appreciate the natural beauty and cultural potential of the beauty of the performing arts as a major attraction for visitors, such as procurement pavilion-style pavilion with traditional architecture in which visitors can see different views of the works of art and typical for the culture of each region in Metro City, then aequipped with gardens around it as a place of recreation, arts and theater and amphitheater facilities for the exclusivetour, will be designed a building hotels and resorts that are placed on the highest plateau in the TW Raman Dam.

Water and Land Recreational activities to do in Tourism Park of Raman Dam Other:

- a. Relaxed in the water (just enjoy the view)
- b. Relax in the Mainland / Site (using Local Transport, like Delman)
- c. Fish
- d. Swimming and playing in water
- e. Aquatic sightseeing tour by boat, Canoe, Water Balloons, water bikes
- f. And Performing Arts Market (Amphi Theater)
- g. Outbound

#### 1.1.2 Education and Agro Tourism

As an integrated tourism area, except as a means of entertainment and recreation, would be a positive value and appeal if the theme of education or special education may be the concept of interactive attractions such as for example the training hall and art crafts that will be seeded in the traditional village area, building or gallery Musuem information on parks, halls in the area of agro superior breeding, fish farming and ranching center, and so forth.

#### 4.1.2.1.Developing Tourism Village

The principle of the development of rural tourism is one of alternative tourism products that can provide the impetus forsustainable rural development as well as have the principles of management, among others, are:

(1) utilize local communityfacilities and infrastructure, (2) benefit the local community, (3) small-scale to facilitate reciprocal relations with the local community, (4) involve the local community, (5) implementing the development of rural tourism product.

#### 4.1.3.3. Conservation

The theme of this conservation, the attractions is the attraction that aims to appreciate the conservation efforts of both the culture and nature as for example in the form of the creation of agro-tourism area in the form of plantations and rice fields, areas, traditional village, the cultivation of plants Sumatra, Law no. 32 of 1990 on protected areas, to the reservoir *sempadannya* 100 m, to the river width is less than 30 m wide river, 50 m either side of the border. While for the more than 30 m, demarcation of more than 100 m, then the potential to be a mini garden, rare plant can be planted or native Sumatra.

#### 1.2. Tourism Facilities

Means of the facilities at the site potential to support a variety of activities because it can provide convenience and comfort during their stay at Park of Raman Dam. The successful development of the site as a Park one of them is the availability of supporting facilities tours.

The facility consists of a public facility entrance gates, counters, gatehouse, office management and information centers, parking

## 1<sup>st</sup> International Conference on Engineering and Technology Development (ICETD 2012)

Universitas Bandar Lampung

Faculty od Engineering and Faculty of Computer Science

areas, parks and pedestrian lights, benches, garbage cans, sign board, kiosk sales and social facilities such as toilets and mosque. The existence of these facilities intended to accommodate the needs of tourists and locals. Plan type and layout of these facilities is based on the spatial plan and circulation.

#### 4.3 Information Management System e-tourism

Information systems in a simple understanding can be defined as a computer-based system that provides information for multiple users with similar needs. Users are typically incorporated in a formal organizational entities, such as department or agency of a government agency that can be translated into Directorate, Division, Section until the smallest unit underneath. Information describing the organization or one of the main system of what has happened in the past, what is happening now and what might happen in the future of the organization.

TW Raman Dam site planning takes attention to several aspects:

#### 1. Environmental Issues

Raman TW Dam construction site, but is intended as a vehicle for recreation, as well as a vehicle for environmentaleducation for visitors. In order for the preservation of nature is always maintained and utilized properly. The location is built, the aspect of environmental conservation and sustainable.

#### 2. First Metro Tempo

In addition in terms of education and recreation, TW Raman Dam has a diversity of cultural, ethnic, religious history that has formed from since very long time ago, then, by building TW Raman Dam it will have a feeling of history that was built back in TW Raman Dam, Metro Tempo themes used in the combination of other themes. It will pick the meaning of the aesthetic and historical value.

#### 3. Alignments of the surrounding communities

TW Raman Dam construction, is expected to have a vision to improve people's lives around it. Apart from the economic, education and participation concerning tourism are expected to form good for the community surroundings.

Designing and planning are developed based on the analysis and conception of the development potential of TW Raman Dam, then the block plan as defined in Fig. Footprint to develop is divided into three stages of development.



Figure 5. Master plan TW Dam Raman

Space consists of public and private space / Intensive. The division of space is intended to accommodate all the needs of tourists visiting and local residents to not damage the existing site conditions whichare a major attraction for tourism activities. For public space that does not need to purchase tickets, being around the gate, madea tourist attraction pedestrian and fishing.

Development space is divided into several sub-spaces, namely sub-recipients and sub-space room service. Sub space is the recipient of the main entrance area (welcome area) leading to the site. The facilities provided in this space form the entrance to the leading edge of the tread. The architecture of the building entrance and other support is the form that has a footprint in order to have a character of unity on the site.

Sub space services contained on the site serves as a central area of tourism activities that are serving all the needs of tourists who visit, whether in the form of goods and tourism services. The facilities provided in this space include parking area, information center and office manager. There are also other tourist support facilities such as souvenir shops, food stalls and refreshments, prayer room, toilets and so forth. Circulation network intended to connect the space, objects and attractions to one another in a travel path for a certain periodof time effectively and efficiently. Plan of the circulation path of tram lines which are connected with the model using modes of transportation Delman, Nor four-wheeled vehicles.

Faculty od Engineering and Faculty of Computer Science



Figure 6 Site Planning waterboom

Planning in the first year to second year, which has priority is Boom in Tread Water Development TW Dam of Raman, approximate area of 4 hectares, is the largest water boom area in the province of Lampung. Area is determined by aspects: the topography, suitability of land types, view area of view, as well as accessibility.

Waterboom planned development consisting of several spacecraft, adjusted for age and type of available rides. Some of the activities that a tourist attracts in waterboom namely: Swimming (original pool)

- Free flow / Flow River / Lazy River.
- Family Wave Pool.
- Kids Mini **Sliding**
- Multi-lane slides / Slides Rider
- High Thrill Slides / Dropdown slides
- Inner Tube Giant Slides for the entirefamily.
- Kids Kingdom
- Aqua Play Features Rain forest trees type
- Inner Tubes Slides / Original Slides
- Sun bath
- Further development in the second stage, is the
  development of Smart Park and itsplay ground. Parks built
  a smart suggestion to introduce the knowledge and
  technology to the people who packed into a tourist
  destination. Planned park is owned by smart TW Raman
  Dam as the embodiment of the vision of one Metro City to
  include education as the hope of Metro City.



Figure 7 Smart Park

Water recreation

development of water recreation, such as the development of the floating restaurants, attractions water bikes, water balloons and mini ferry, is the second stage of development.



Figure 8WaterRecreationSite Planning



Figure 9 Restaurant and Tourism Lake

Development of a TW Raman Damrestaurant in the middle of the lake, Restaurant for visitors who want to take a longer time at the lake as one of the tourist facilities, and visitors can enjoy the beauty of the lake while eating snacks on offer here. Facilities available, there are mini ferry that can take tourists around the lake to enjoy the sights and attractions using water duck.

Faculty od Engineering and Faculty of Computer Science



Figure 10Photo-gate restaurant

 VillageTourismThe thirdstage of development, is developing rural tourism, whichaimed for thedevelopment ofhandicrafts,homeindustriesand thepreservation oflocalculture. Development ofrural tourisminTW Raman Damfootprintexploitingresourcesinruralareasresulting inlittleornometroat allharmfulinfluences, increase producingandprotectionfor the environmentandculture.



Figure 11Development-Tourism Village

Development ofrural tourismsitetoshare in thetraditional life of the population of all the Metrocities. Tourists will be taken to a site that resembles the villages which are natural and will be treated well, a comfortable accomodation, local food and drink and awel come that would be characteristic of rural tourism Raman Dam. Examples of local crafts will be on displayand can be purchased by tourists. Local attractions, is shown to tourist by a trained guide. Traditional house that is characteristic of a Metrocity where tourists will stay and interact with the residents.

Unspoiledscenerymadebeautiful,quietatmospherein <u>thedeas</u>isa characteristic thatwillbe formedand distinctfrom thecity, anda

friendlypopulationandahighsense of family, butit adds to the knowledge of rural life.

#### Main Entrance

Mainentranceis areceptionroomon thetreadsub. Serves as agateway tothe entrance and exits ite for tourists. On the inner side of the gate provided the gatehouse.

Gatebuildingusingarchitectural designof buildingspastandthe DutchEast Indieswiththename plateon theupperside of thegateto beclearly visible tothe tourists

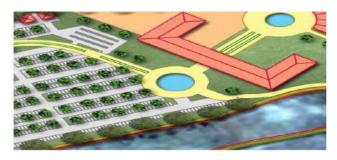


Figure 12Site PlanningMain entrance



Figure 13 Tourist Park Area

#### IV. CONCLUSIONS AND SUGGESTIONS

Considering the vision, mission, then the conclusions in the Development of TW Raman Dam include: Development Plan and Environmental Quality Management System based on Information Technology. Development in terms transportation, there should be a public transport route / routes provided to the TW Raman Dam or create a terminal. Park Masterplan result of this Raman Dam, the next step is the preparation of a detailed plan design (DED). So the end result will provide an overview the development of Raman Dam Park destinations Feasibility Study and Preparation of Development Economics TW Raman Dam. Coordination between crossdistrict, the development potential of TW Raman Dam, for example coordination with stakeholders, especially for Central and Eastern Lampung Districts and international access through 1st International Conference on Engineering and Technology Development (ICETD 2012)

Universitas Bandar Lampung

Faculty od Engineering and Faculty of Computer Science

land to the TW Raman Dam. Improving the Role and Capacity of Local Communities.

TW Raman Dam management should enhance the role and capacity of communities, ranging from planning, procurement of seeds, planting, maintenance, supervision, organization of infrastructure and facilities. In order to optimize the role of the community needs to increase community capacity and skills, as well as assistance in the implementation of activities.

Through this strategy is expected to increase local ownership and local responsibility in the management of TW Raman Dam. Strengthening Institutional

Management of TW Raman Dam. Mechanism and the role of the rule of TW Raman Dam management activities, both on land and land owned by the state, formulated with the involvement of all stakeholders. Synergized by the presence of traditional institutions of local government institutions in urban forest management, so that the vertical and horizontal coordination occurs optimal, effective and efficient. Brought KISS (Coordination. Integration. Synchronization synergistic) in TW Raman Dam stated that TW Raman Dam Region has no activities conducted by various institutions / agencies, it is necessary for coordination, integration. stakeholders, synchronization and synergy among includinggovernment, public, private and NGOs. Thus there is no overlap of interests between sectors, but each sector has a role each.

Building a forum in Maintenance of Environmental Quality. TW Raman Dam maxsimise its function when the plant well planted. Therefore it is necessary to build unity in the maintenance of environmental quality so that there is involvement of all stakeholders, including government (relevant agencies) and communities in the development and maintenance of urban forests.

#### REFERENCES

- [1] About Agritourism athttp://www.farmstop.com/aboutagritourism.asp
- [2] Ariyanto. 2003. Ekonomi Pariwisata Jakarta: Pada http://www.geocities.com/ariyanto eks79/home.htm
- [3] Deptan, 2005. "Agrowisata Meningkatkan Pendapatan Petani" pada<a href="http://database.deptan.go.id">http://database.deptan.go.id</a>
- [4] Boerhanoeddin, Zuraida, 2005., E-Commerce In Indonesia; Indonesian Satellite Corp
- [5] Prisma, 2003., E-Tourism: Prisma Strategic Guideline 6, http://www.prisma-eu.net
- [6] ISO 9001:2008, Standard. Quality Management System. International Organization of Standardization.
   [7] ISO 14001:2004, Standard. Environment Management System.
- International Organization of Standardization.
  [8] World Tourism Organization (2003/2004). Tourism Highlights. See
- http://www.world-tourism
- [9] World Tourism Organization (2004). Compendium of Tourism Statistics. See <a href="http://www.world-tourism.org">http://www.world-tourism.org</a>

World Tourism Organization (2006). Tourism Highlights. See http://www.world-tourism

